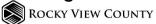


D-2 Attachment A Page 1 of 6



Location & Context

Redesignation Proposal

To redesignate the subject lands from Agricultural, **Small Parcel District** (A-SML p8.1) to Business, Live-Work District (B-LWK) to accommodate future business uses on the lands

Division: 6 Roll: 03323013 File: PL20210161 Printed: Mar 18, 2024 Legal: Block:1 Plan:7311129



D-2 Attachment A Page 2 of 6 ROCKY VIEW COUNTY



Redesignation Proposal

To redesignate the subject lands from Agricultural, Small Parcel District (A-SML p8.1) to Business, Live-Work District (B-LWK) to accommodate future business uses on the lands

Division: 6
Roll: 03323013
File: PL20210161
Printed: Mar 18, 2024
Legal: Block: 1 Plan: 7311129
within NW-23-23-28-W04M

Attachment 'A': Map Set

ROPOSED SHOP

ROPOSED BERMS

HWY 560

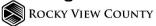
EXISTING RESIDENCE
TO BE CONVERTED TO OFFICE

-EXISTING APPROACHES

RGE RD 282

EXISTING SHOPS





Development Proposal

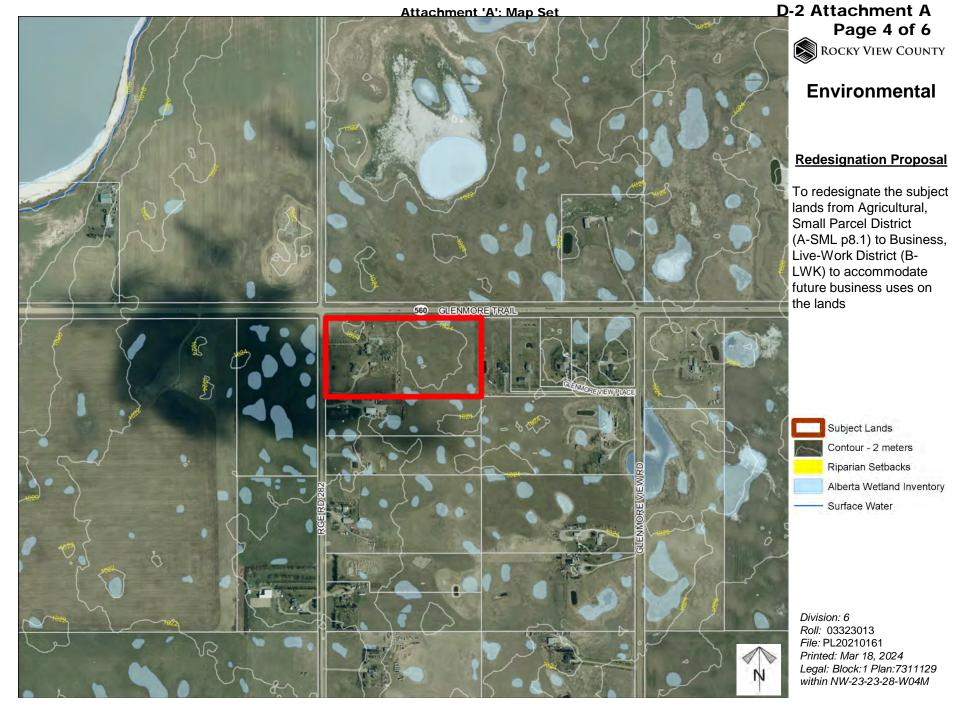
Redesignation Proposal


To redesignate the subject lands from Agricultural, Small Parcel District (A-SML p8.1) to Business, Live-Work District (B-LWK) to accommodate future business uses on the lands



PROPOSED STORM POND LOCATION

Division: 6
Roll: 03323013
File: PL20210161
Printed: Mar 18, 2024
Legal: Block:1 Plan:7311129
within NW-23-23-28-W04M





Soil **Classifications**

Page 5 of 6

Redesignation Proposal

To redesignate the subject lands from Agricultural, **Small Parcel District** (A-SML p8.1) to Business, Live-Work District (B-LWK) to accommodate future business uses on the lands

Division: 6 Roll: 03323013 File: PL20210161 Printed: Mar 18, 2024 Legal: Block:1 Plan:7311129

within NW-23-23-28-W04M

