

Location & Context

#### **Road Closure Proposal**

To close for consolidation, a +/- 3.92 Acre portion of road allowance shown on Plan 2344JK. To be consolidated with a portion of the SW-02-28-04-W5M



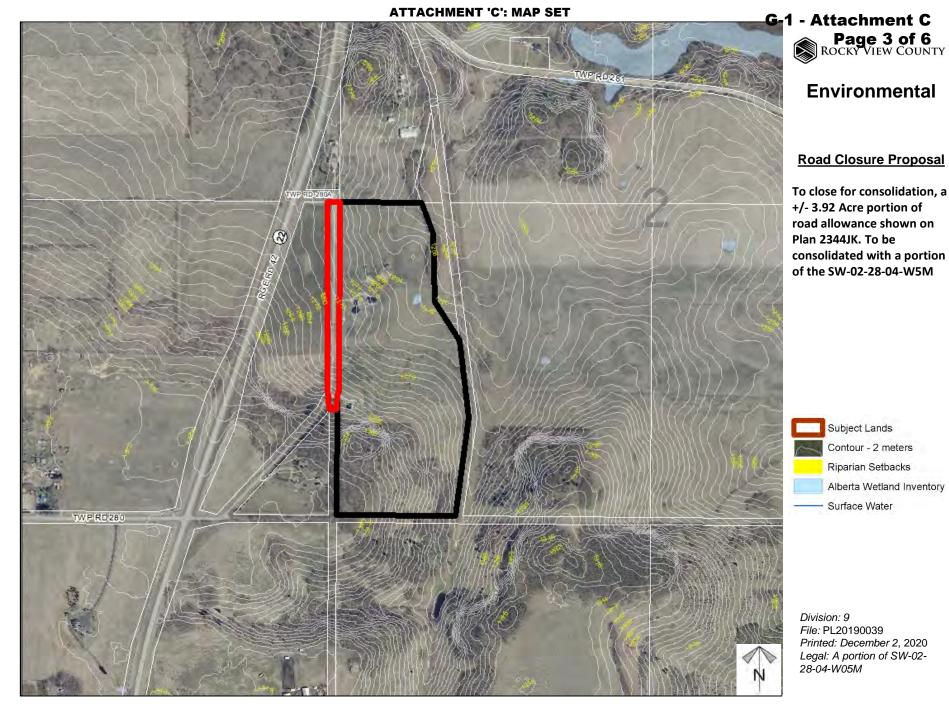
G-1 - Attachment C

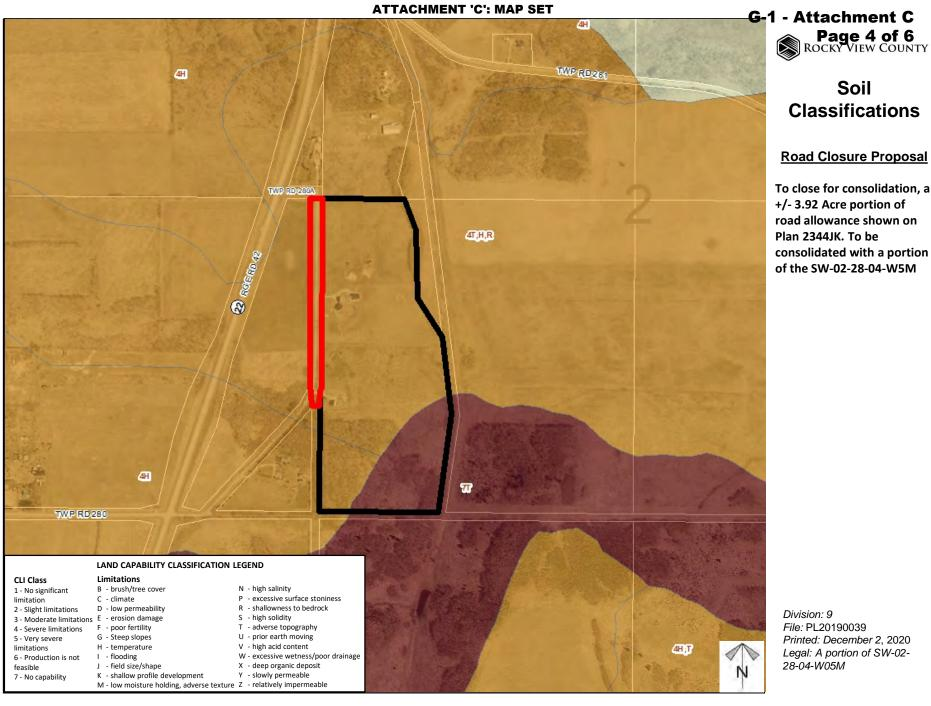
Page 2 of 6
ROCKY VIEW COUNTY

## Development Proposal

#### **Road Closure Proposal**

To close for consolidation, a +/- 3.92 Acre portion of road allowance shown on Plan 2344JK. To be consolidated with a portion of the SW-02-28-04-W5M

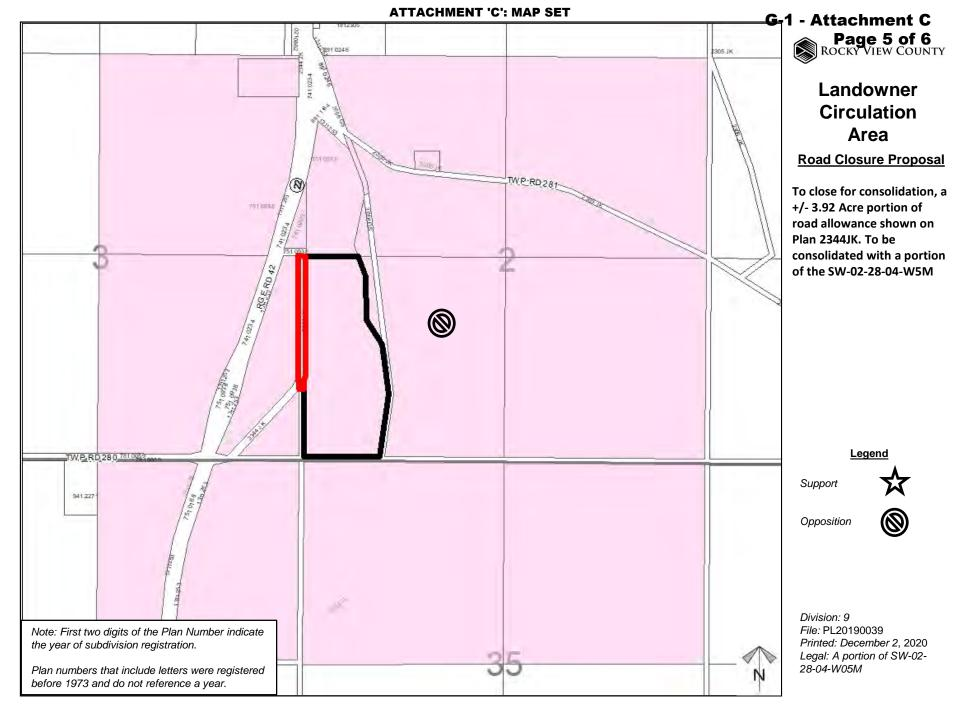


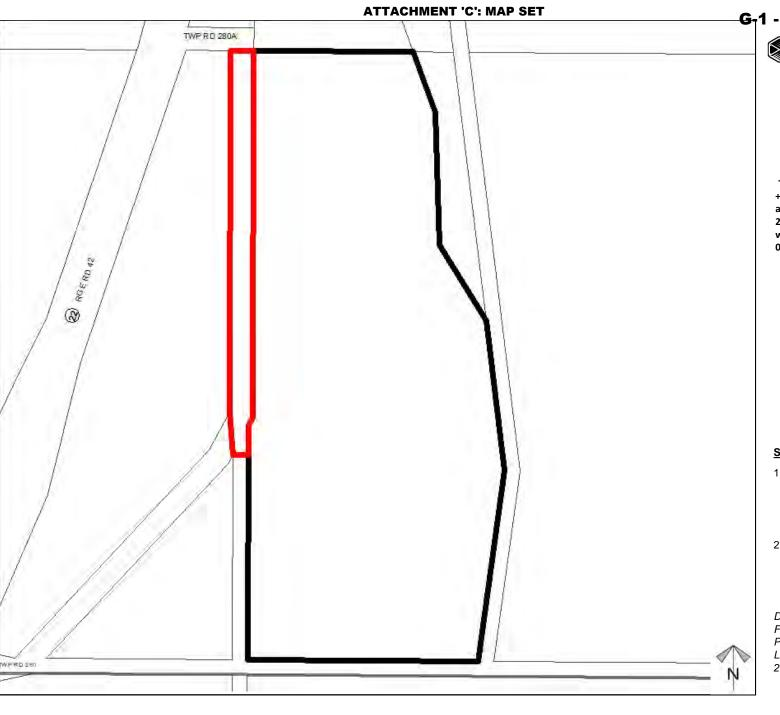


Soil **Classifications** 

#### **Road Closure Proposal**

To close for consolidation, a +/- 3.92 Acre portion of road allowance shown on Plan 2344JK. To be consolidated with a portion of the SW-02-28-04-W5M





# G-1 - Attachment C Page 6 of 6 ROCKY VIEW COUNTY

### Road Closure Proposal

To close for consolidation, a +/- 3.92 Acre portion of road allowance shown on Plan 2344JK. To be consolidated with a portion of the SW-02-28-04-W5M

#### Surveyor's Notes:

- Parcels must meet minimum size and setback requirements of Land Use Bylaw C-4841-97.
- Refer to Notice of Transmittal for approval conditions related to this Tentative Plan.