

G-2 - Attachment B Page 1 of 6 ROCKY VIEW COUNTY

Location & Context

<u>Conceptual Scheme</u> <u>Proposal</u>

To adopt the Bridge Industrial Park Conceptual Scheme that provides a policy framework to guide future redesignation and subdivision applications for a full-serviced industrial park.

Division: 5

Roll: 05306005 / 05306001

File: PL20200150

Legal: SE-06-25-28-W04M

ATTACHMENT 'B': MAP SET PUL Lot 9 ER Lot 8 Lot 13 PRODUCTS PIPELINE R/W Lot 10 Lot 7 Lot 14 Lot 6 Lot 12 Lot 11 Lot 15 **RANGE ROAD 285** Lot 1 Lot 3 Lot 5 Lot 2 Lot 4 RANGE Lot 16 ROAD PUL Lot 18 290 / 84 Lot 19 Lot 17 ST MR Lot 20 ME **TOWNSHIP ROAD 250** Special, Public Service District (MR, ER, PUL & Private Institutional Site) Conceptual Scheme Boundary Industrial, Light District (I-LHT) Direct Control District (Private Irrigation Parcel)

G 2 - Attachment B



Development Concept

Conceptual Scheme Proposal

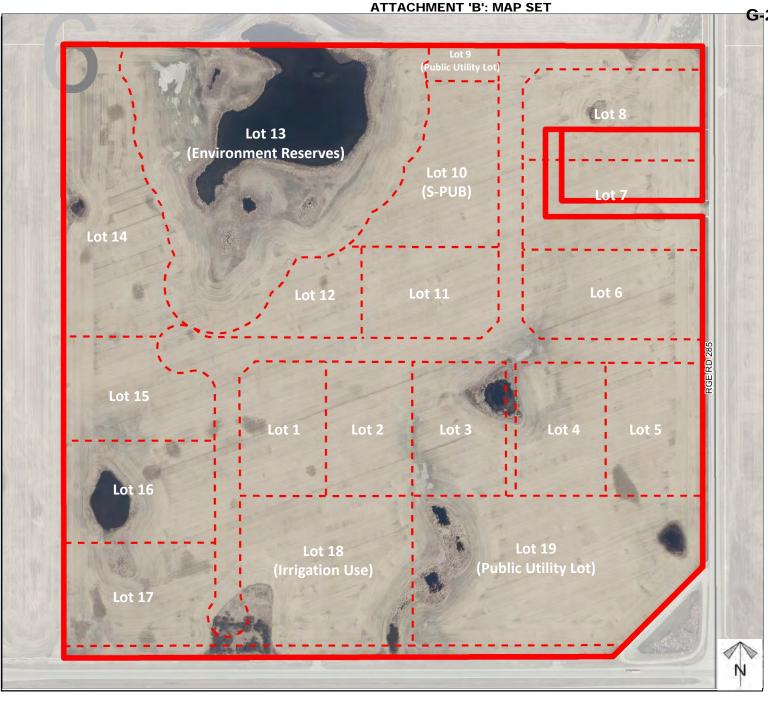
To adopt the Bridge Industrial Park Conceptual Scheme that provides a policy framework to guide future redesignation and subdivision applications for a full-serviced industrial park.

Division: 5

Roll: 05306005 / 05306001

File: PL20200150

Legal: SE-06-25-28-W04M



G-2 - Attachment B
Page 3 of 6
ROCKY VIEW COUNTY

Development Proposal

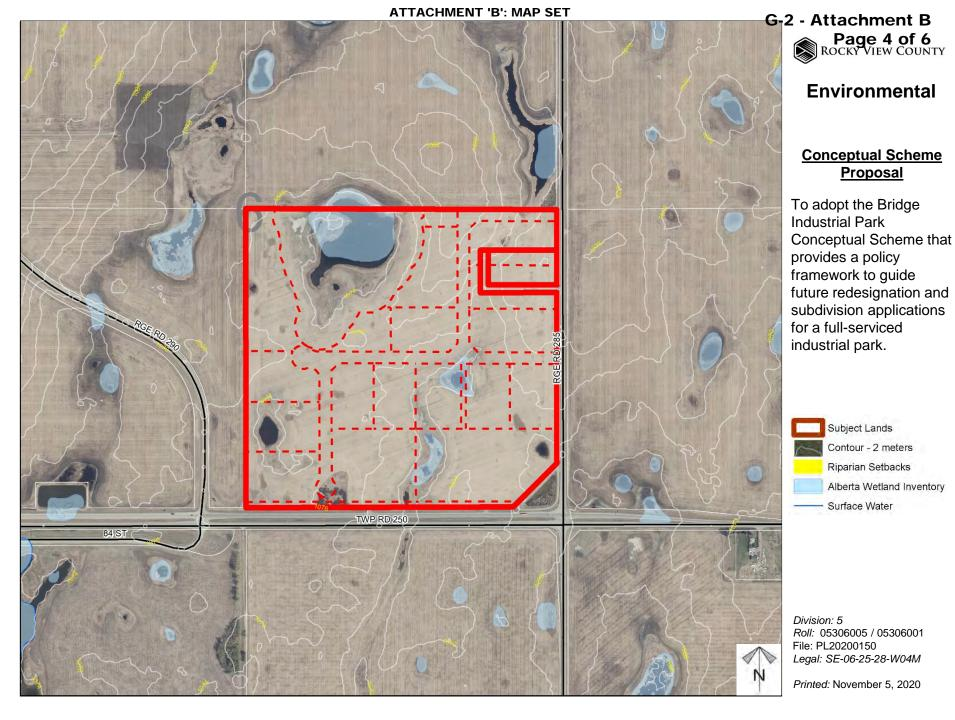
<u>Conceptual Scheme</u> <u>Proposal</u>

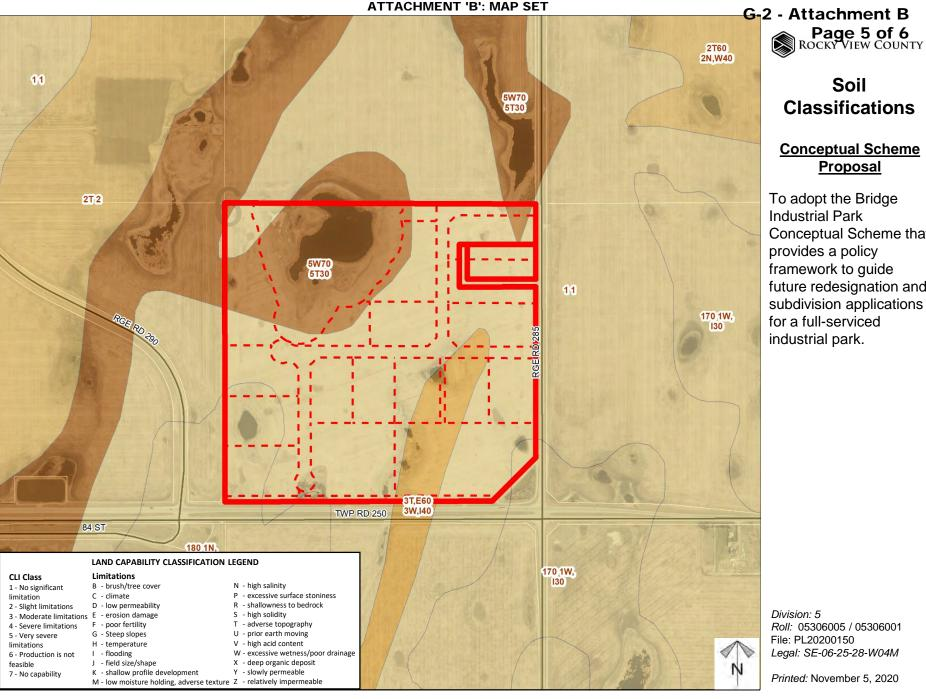
To adopt the Bridge Industrial Park Conceptual Scheme that provides a policy framework to guide future redesignation and subdivision applications for a full-serviced industrial park.

Division: 5

Roll: 05306005 / 05306001

File: PL20200150 Legal: SE-06-25-28-W04M





Soil **Classifications**

Conceptual Scheme Proposal

To adopt the Bridge **Industrial Park** Conceptual Scheme that provides a policy framework to guide future redesignation and subdivision applications for a full-serviced industrial park.

Division: 5

Roll: 05306005 / 05306001

File: PL20200150

Legal: SE-06-25-28-W04M

