

Location & Context

Redesignation Proposal

To redesignate the subject lands from Agricultural, Small Parcel District (A-SML) to Agricultural, Small Parcel District (A-SML p8.1), Residential Rural District (R-RUR p4.0), and Residential Rural District (R-RUR), and from Residential, Country Residential District (R-CRD) to Residential, Rural District (R-RUR), in order to facilitate future subdivision and boundary adjustment.

Division: 9 Roll: 06704032 / 06704041 File: PL20200016 Legal: Lot 3 and 4, Block 1, Plan 121255, NE-04-26-03-W05M Printed: October 20, 2020

ATTACHMENT 'D': MAP SET A-SML \rightarrow R-RUR p4.0 A-SML \rightarrow A-SML p8.1 ± 12.14 ac ± 20.50 ac A-SML → R-RUR ± 2.00 ac R-CRD → R-RUR ± 2.00 ac $A-SML \rightarrow R-RUR$ p4.0 ± 14.93 ac **A-SML** → **A-SML** p8.1 ± 20.91 ac

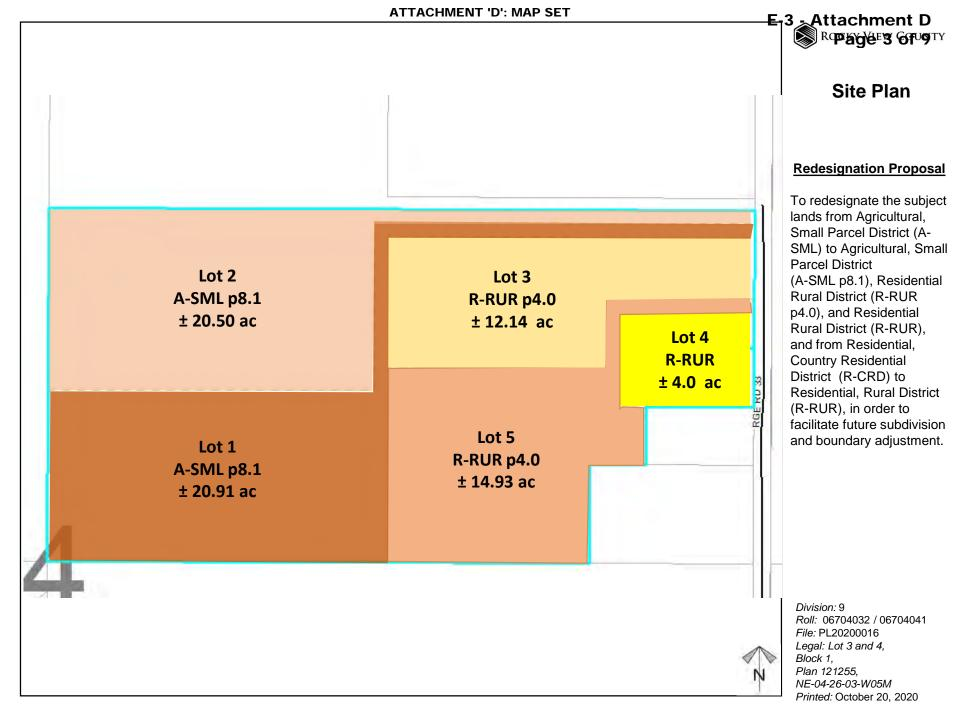
E-3 - Attachment D

Development Proposal

Redesignation Proposal

To redesignate the subject lands from Agricultural, Small Parcel District (A-SML) to Agricultural, Small Parcel District (A-SML p8.1), Residential Rural District (R-RUR p4.0), and Residential Rural District (R-RUR), and from Residential. Country Residential District (R-CRD) to Residential, Rural District (R-RUR), in order to facilitate future subdivision and boundary adjustment.

Division: 9
Roll: 06704032 / 06704041
File: PL20200016
Legal: Lot 3 and 4,
Block 1,
Plan 121255,
NE-04-26-03-W05M
Printed: October 20, 2020



E-3 - Attachment D

Bearspaw Area Structure Plan

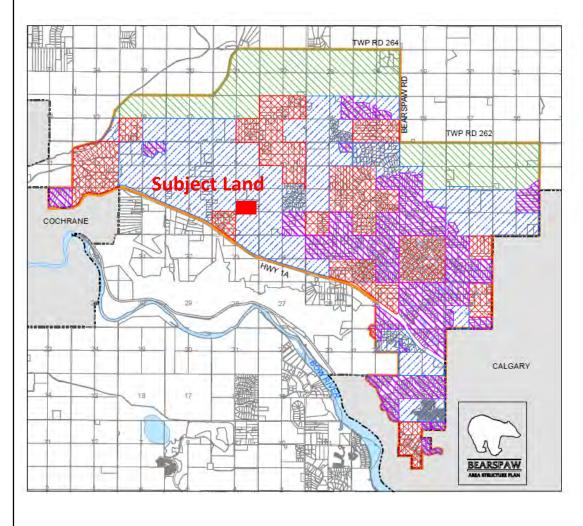


Figure 3: Concept Plans

As Area

Lands within Development Priority
Area 1 Recommended for Concept Plans

Lands within Development Priority
Areas 28.3 requiring Concept Plans

Lands within Development Priority
Area 4 are subject to the Agricultural
Provisions of this Plan

Lands generally not requiring

Concept Plans

Note: The subject land is located in the Development Priority Area 2& 3, requiring Concept Plan

Redesignation Proposal

To redesignate the subject lands from Agricultural, Small Parcel District (A-SML) to Agricultural, Small Parcel District (A-SML p8.1), Residential Rural District (R-RUR p4.0), and Residential Rural District (R-RUR), and from Residential. Country Residential District (R-CRD) to Residential, Rural District (R-RUR), in order to facilitate future subdivision and boundary adjustment.

Division: 9
Roll: 06704032 / 06704041
File: PL20200016
Legal: Lot 3 and 4,
Block 1,
Plan 121255,
NE-04-26-03-W05M

Printed: October 20, 2020

E-3 - Attachment D

Bearspaw Area Structure Plan

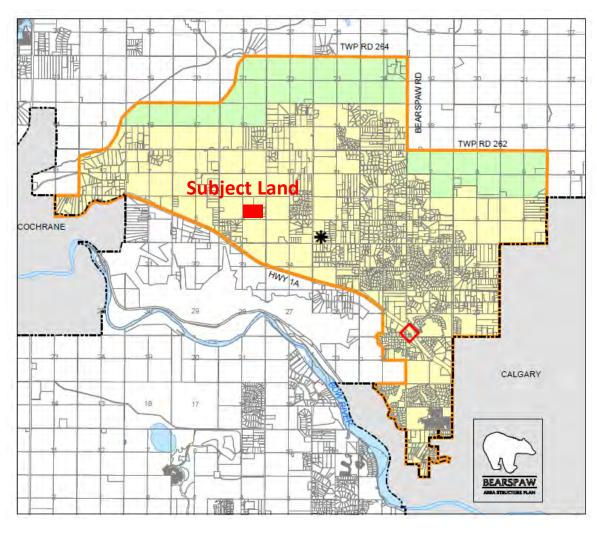


Figure 7: Future Land Use Scenario

ASP Area

* Public Institutional

Rural Commercial

Agricultural

Country Residential

Note: The subject land is located in the area identified as future residential use

Redesignation Proposal

To redesignate the subject lands from Agricultural, Small Parcel District (A-SML) to Agricultural, Small Parcel District (A-SML p8.1), Residential Rural District (R-RUR p4.0), and Residential Rural District (R-RUR), and from Residential. Country Residential District (R-CRD) to Residential, Rural District (R-RUR), in order to facilitate future subdivision and boundary adjustment.

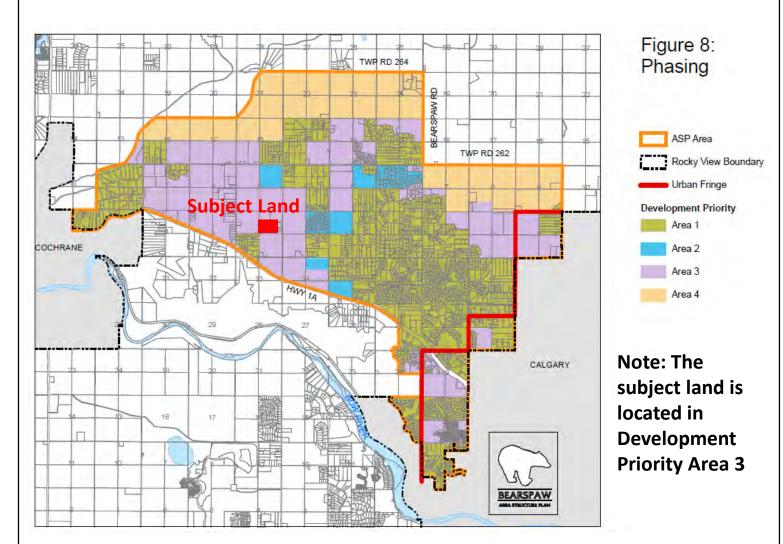
Division: 9 Roll: 06704032 / 06704041 File: PL20200016 Legal: Lot 3 and 4,

Block 1, Plan 121255,

NE-04-26-03-W05M Printed: October 20, 2020

E₁3 - Attachment D ROPENOLER OF USTY

Bearspaw Area Structure Plan



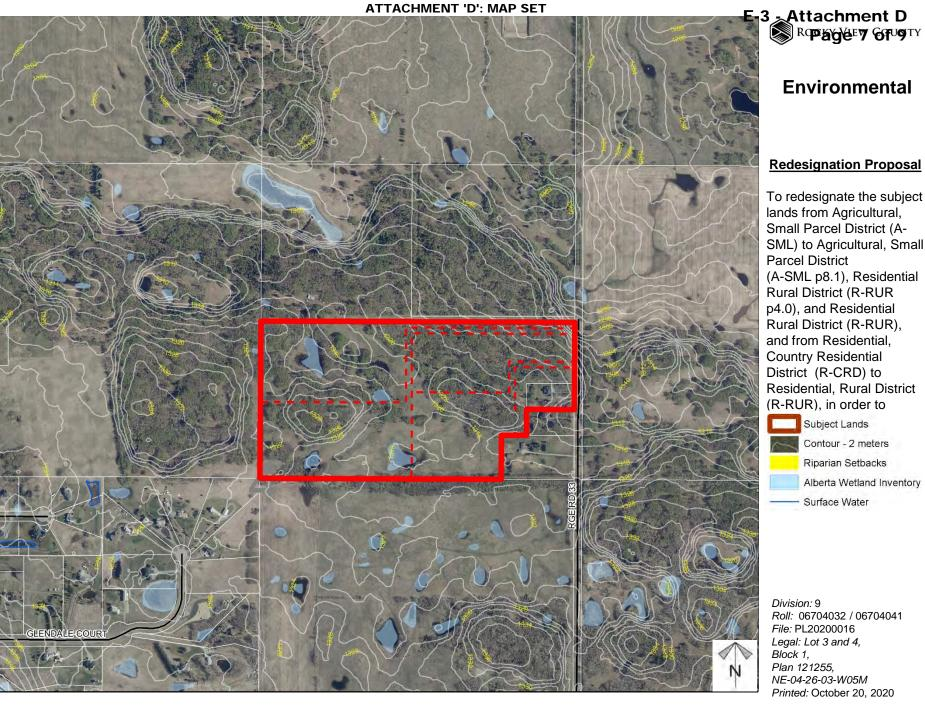
Redesignation Proposal

To redesignate the subject lands from Agricultural, Small Parcel District (A-SML) to Agricultural, Small Parcel District (A-SML p8.1), Residential Rural District (R-RUR p4.0), and Residential Rural District (R-RUR), and from Residential. Country Residential District (R-CRD) to Residential, Rural District (R-RUR), in order to facilitate future subdivision and boundary adjustment.

Division: 9

Roll: 06704032 / 06704041 File: PL20200016 Legal: Lot 3 and 4, Block 1, Plan 121255, NE-04-26-03-W05M

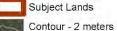
Printed: October 20, 2020



Environmental

Redesignation Proposal

To redesignate the subject lands from Agricultural, Small Parcel District (A-SML) to Agricultural, Small Parcel District (A-SML p8.1), Residential Rural District (R-RUR p4.0), and Residential Rural District (R-RUR), and from Residential, Country Residential District (R-CRD) to Residential, Rural District (R-RUR), in order to



Subject Lands



Riparian Setbacks





Alberta Wetland Inventory

Surface Water

Division: 9 Roll: 06704032 / 06704041 File: PL20200016 Legal: Lot 3 and 4, Block 1, Plan 121255,

NE-04-26-03-W05M Printed: October 20, 2020

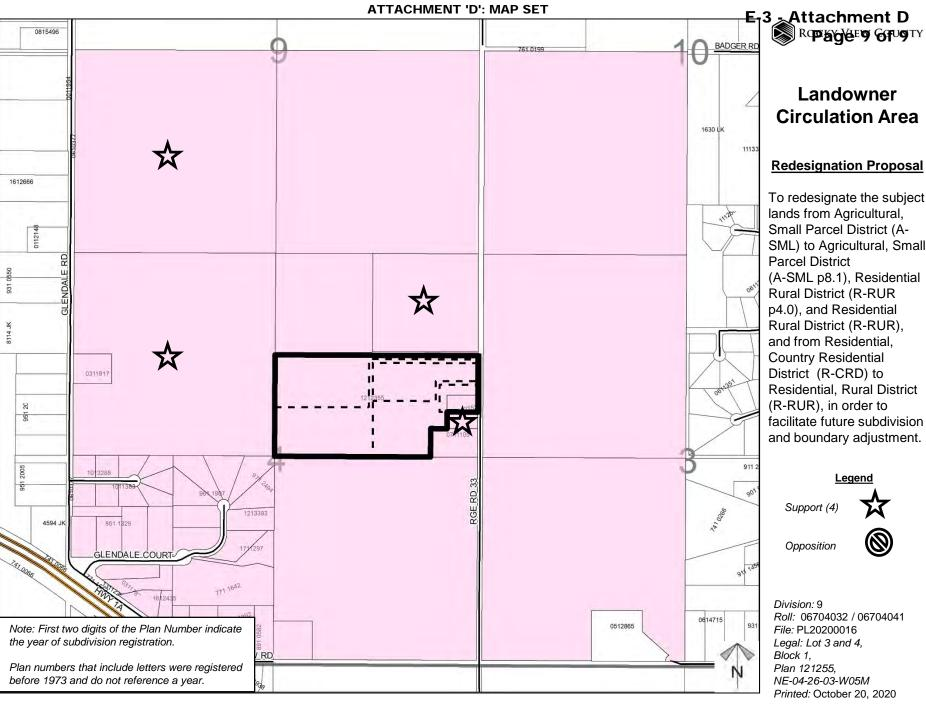
ATTACHMENT 'D': MAP SET E-3 - Attachment D 3C 3 3C(3) 6W60 6S,T40 6T,E 6 414 3C 3 4114 5T,D 5 5T,D 5 4T90 4W10 LAND CAPABILITY CLASSIFICATION LEGEND Limitations CLI Class 1 - No significant B - brush/tree cover N - high salinity limitation C - climate P - excessive surface stoniness R - shallowness to bedrock 2 - Slight limitations D - low permeability S - high solidity 3 - Moderate limitations E - erosion damage T - adverse topography F - poor fertility 4 - Severe limitations U - prior earth moving G - Steep slopes 5 - Very severe V - high acid content H - temperature limitations W - excessive wetness/poor drainage 6 - Production is not I - flooding X - deep organic deposit feasible J - field size/shape K - shallow profile development Y - slowly permeable 7 - No capability M - low moisture holding, adverse texture Z - relatively impermeable

Soil Classifications

Redesignation Proposal

To redesignate the subject lands from Agricultural, Small Parcel District (A-SML) to Agricultural, Small Parcel District (A-SML p8.1), Residential Rural District (R-RUR p4.0), and Residential Rural District (R-RUR), and from Residential, Country Residential District (R-CRD) to Residential, Rural District (R-RUR), in order to facilitate future subdivision and boundary adjustment.

Division: 9 Roll: 06704032 / 06704041 File: PL20200016 Legal: Lot 3 and 4, Block 1, Plan 121255, NE-04-26-03-W05M Printed: October 20, 2020



Landowner **Circulation Area**

Redesignation Proposal

To redesignate the subject lands from Agricultural, Small Parcel District (A-SML) to Agricultural, Small Parcel District (A-SML p8.1), Residential Rural District (R-RUR p4.0), and Residential Rural District (R-RUR), and from Residential, Country Residential District (R-CRD) to Residential, Rural District (R-RUR), in order to facilitate future subdivision and boundary adjustment.



Support (4)



Opposition



Division: 9 Roll: 06704032 / 06704041 File: PL20200016 Legal: Lot 3 and 4, Block 1, Plan 121255,

NE-04-26-03-W05M Printed: October 20, 2020