

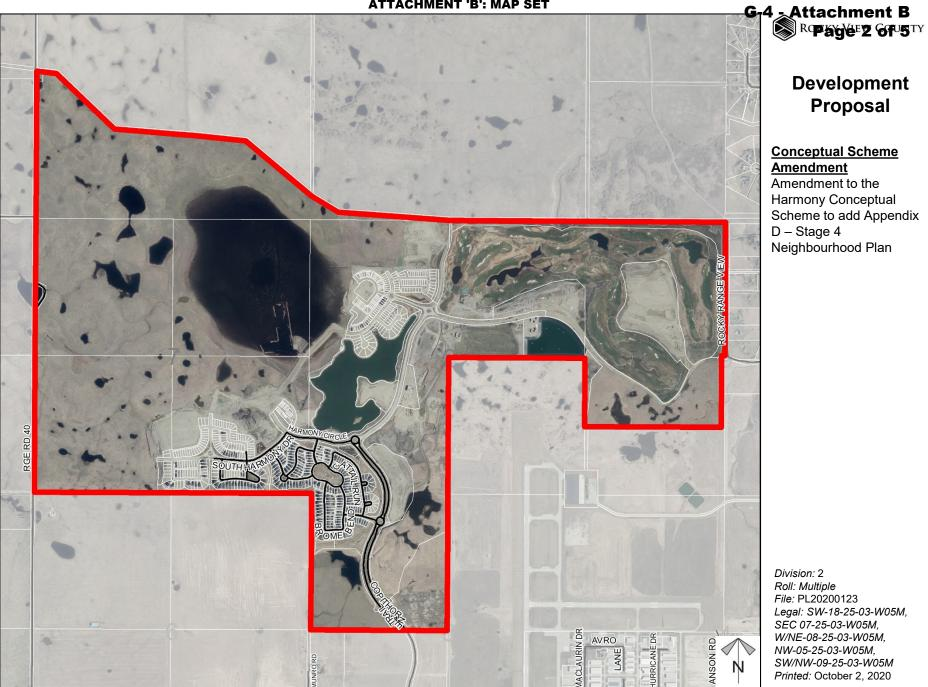
Location & Context

Conceptual Scheme

Amendment to the Harmony Conceptual Scheme to add Appendix Neighbourhood Plan

Legal: SW-18-25-03-W05M, SEC 07-25-03-W05M, W/NE-08-25-03-W05M, NW-05-25-03-W05M, SW/NW-09-25-03-W05M Printed: October 2, 2020

ATTACHMENT 'B': MAP SET



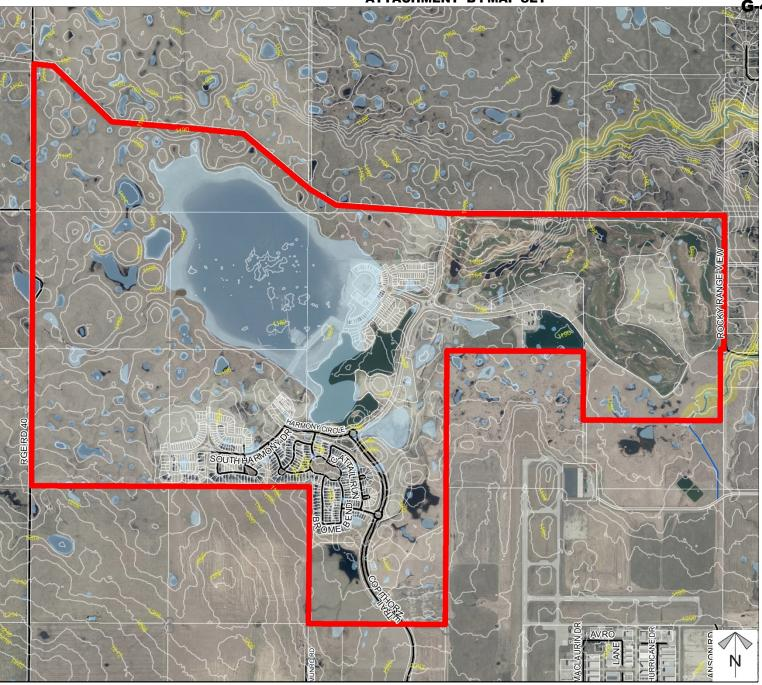
Development Proposal

Conceptual Scheme **Amendment**

Amendment to the Harmony Conceptual Scheme to add Appendix D – Stage 4 Neighbourhood Plan

Division: 2 Roll: Multiple File: PL20200123 Legal: SW-18-25-03-W05M, SEC 07-25-03-W05M, W/NE-08-25-03-W05M, NW-05-25-03-W05M, SW/NW-09-25-03-W05M Printed: October 2, 2020

ATTACHMENT 'B': MAP SET



4 - Attachment B Rœrage:3 of 51

Environmental

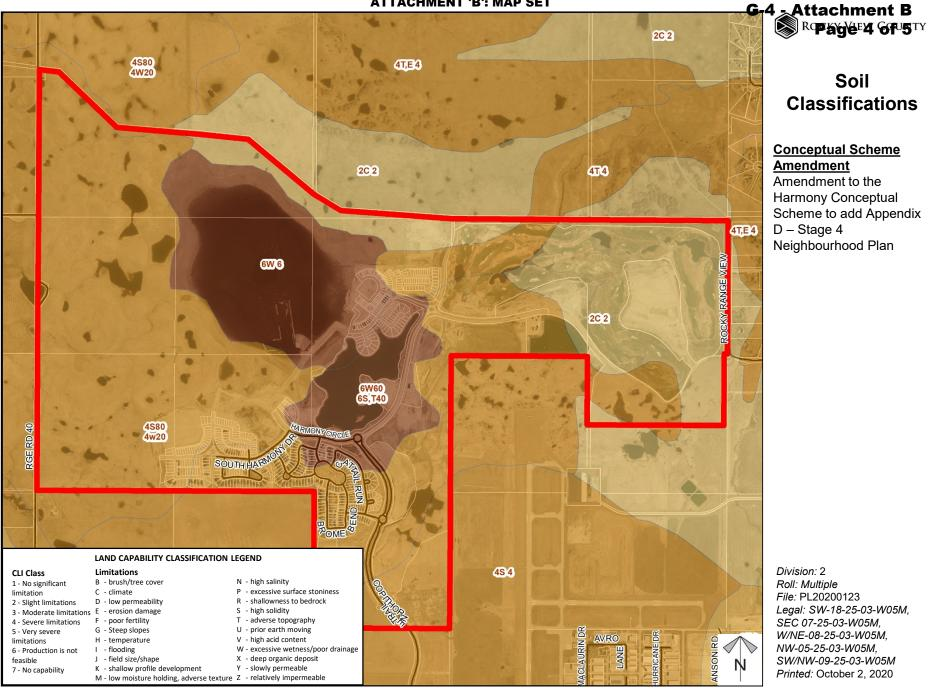
<u>Conceptual Scheme</u> <u>Amendment</u>

Amendment to the Harmony Conceptual Scheme to add Appendix D – Stage 4 Neighbourhood Plan

Subject Lands Contour - 2 meters Riparian Setbacks Alberta Wetland Inventory Surface Water

Division: 2 Roll: Multiple File: PL20200123 Legal: SW-18-25-03-W05M, SEC 07-25-03-W05M, W/NE-08-25-03-W05M, NW-05-25-03-W05M, SW/NW-09-25-03-W05M Printed: October 2, 2020

ATTACHMENT 'B': MAP SET



Soil Classifications

Conceptual Scheme Amendment

Amendment to the Harmony Conceptual Scheme to add Appendix D – Stage 4 Neighbourhood Plan

Division: 2 Roll: Multiple File: PL20200123 Legal: SW-18-25-03-W05M, SEC 07-25-03-W05M, W/NE-08-25-03-W05M. NW-05-25-03-W05M, SW/NW-09-25-03-W05M Printed: October 2, 2020

